


a. G 6020 (Iymery), chamber 3, west wall, northern section, texts {2.152–2.153} (photograph by Weeks Expedition)



b. G 6020 (Iymery), chamber 3, north wall, texts {2.154– $2.156}$ (MFA A 4432)



a. G 6030 (Ity), drum over entrance, text {3.1} (MFA B 8941)



b. G 6030 (Ity), entrance, south jamb, texts {3.2– 3.3} (MFA A 7957)



c. G 6030 (Ity), architrave, north end, texts {3.9} (MFA A 7993)




a. G 6030 (Ity), architrave, south end, text $\{3.9\}$ (MFA A 7989)



b. G 6040 (Shepseskafankh), lintel, text {4.1} (MFA A 3664)




G6040 (Shepseskafankh), chamber 2, east wall, main figure (MFA A 7987)





 $G~6040~(Shepseskafankh), chamber~2, south~wall,~text~\{4.6\}~(MFA~A~7978~[top],~and~A~7986~[bottom])\\$





 $G~6040~(Shepseskafankh), chamber~2, south~wall~continued, text~\{4.73\}~(MFA~A~7979~[top], and~A~7988~[bottom])$



a. G 6040 (Shepseskafankh), chamber 2, south wall continued, text {4.73} (MFA A 7974)



b. G 6040 (Shepseskafankh), chamber 2, west wall, text {4.83} (MFA A 8009)




a. Great Western Cemetery, Giza. The G 6000 complex lies top center, across the road and to the north (right) of the corner of the Chephren Pyramid. View to west (photograph by Weeks expedition)




b. Clearing of Cemetery G 6000, winter, 1925. Workmen are exposing the south face of mastaba G 6010 and the adjacent mastabas G 6014, G 6015, and G 6016. View to northeast. (MFA A 3665)



a. Cemetery G 6000, view to northwest, summer, 1972. G 6010 lies in the center, with remains of G 6012 and G 6014 exposed. To the north (right) lie G 6020 and G 6030 (photograph by Weeks Expedition)



b. Entrance to G 6010 portico during clearing, November, 1925. The doorway to G 6020 lies at the right. View to west (MFA A 3660)



 $Entrance\ of\ G\ 6010\ portico,\ with\ courtyard\ beyond,\ summer,\ 1972.\ View\ to\ west\ (photograph\ by\ Weeks\ Expedition)$